

Balkan countries

Baltic countries

Cyrillic

human geography

physical geography

steppe

south of the Danube are the Balkan countries, along the Balkan Peninsula: these include **Croatia**, **Albania**, **Bosnia-Herzegovina**, **Bulgaria and Kosovo**

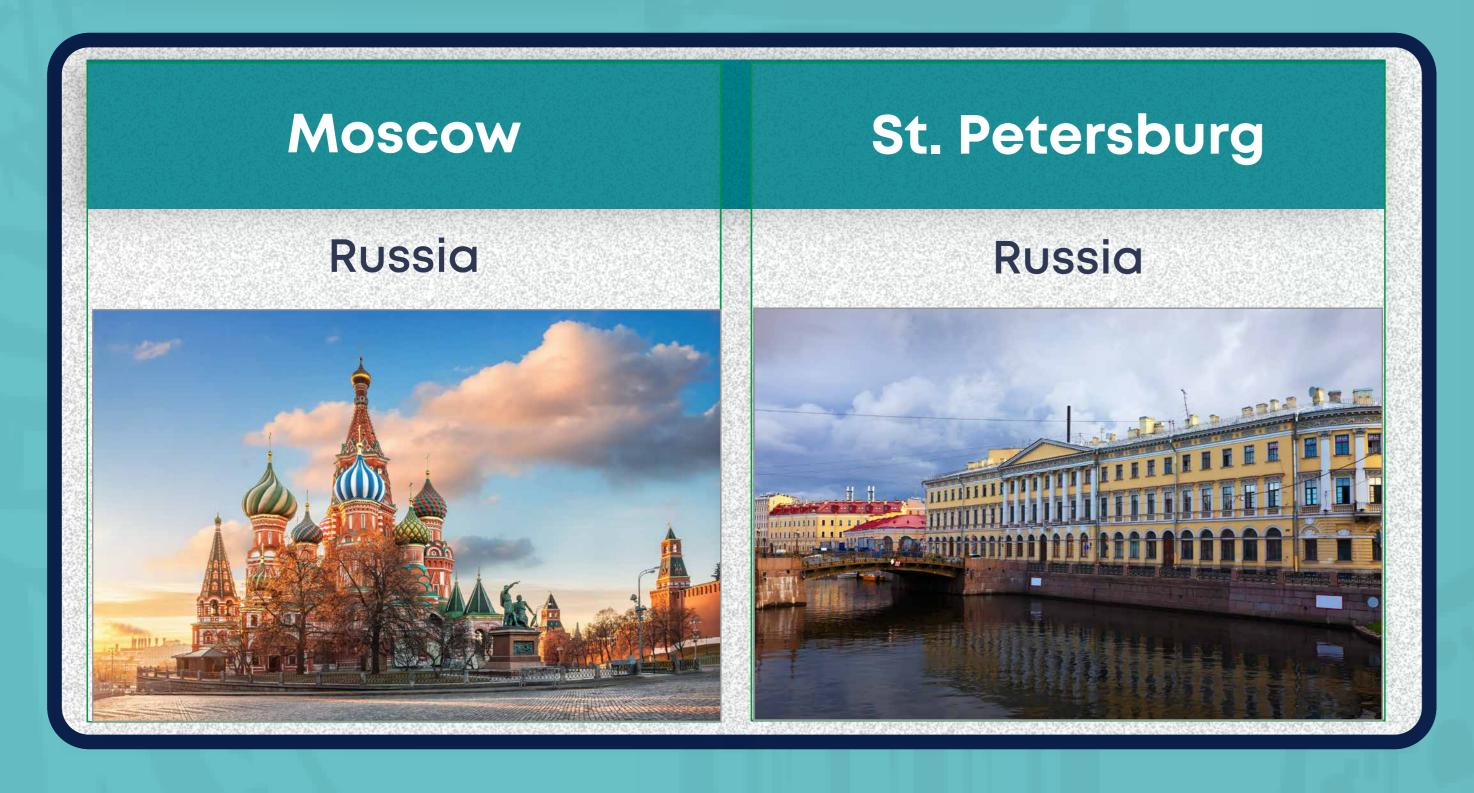
countries located on the Baltic Sea: Latvia, Lithuania and Estonia (this term sometimes includes Poland)

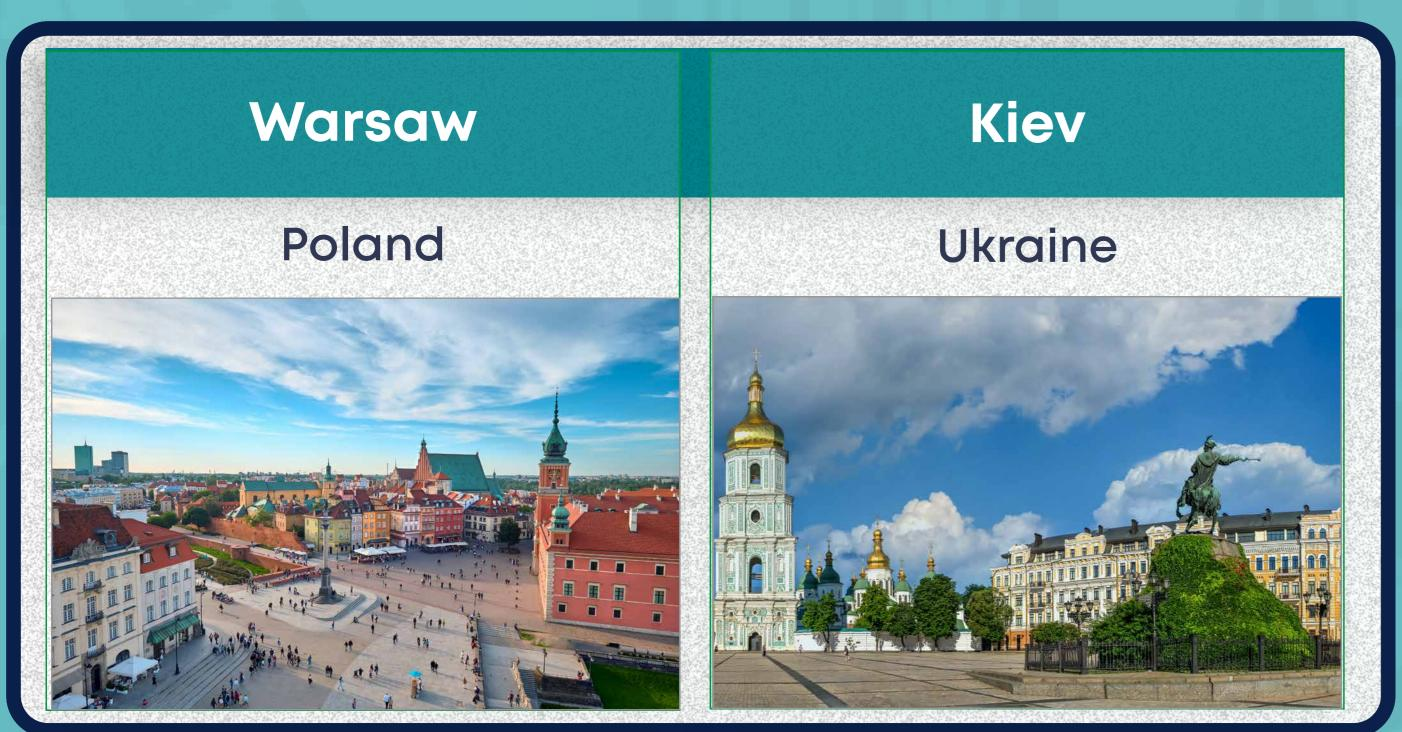
the **alphabet used in Russia**, named after St. Cyril who translated the Bible

the geographical study of people and their communities, cultures, economies and interactions with the environment

the geographical study of processes and patterns in the natural environment

flat grassland with few or no trees






example of Cyrillic alphabet:

АБВГДЕ ЖЗИЙК ЛМНОП РСТУФ ХЦЧЩЩ ЫЭЮЯ



Eastern European Seas:

Caspian Sea
Black Sea
Adriatic Sea
Baltic Sea







population 144,463,451



capital city

Moscow



main language
Russian (РУССКИЙ)



currency
Russian ruble (₽)(RUB)