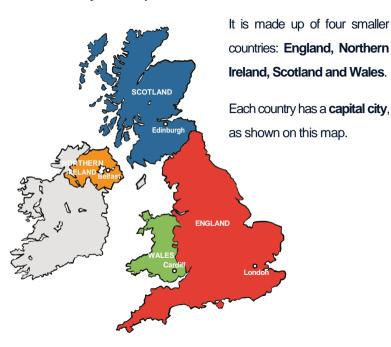
The United Kingdom and my region Knowledge Organiser

The United Kingdom

The United Kingdom of Great Britain and Northern Ireland is an island country in Europe.



Regions

England is split up into smaller sections called regions.

Each of these regions contains counties, cities, towns and villages.



www.grammarsaurus.co.uk

Counties

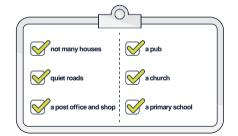
Counties are areas of land made up of **countryside** and different settlements. Here are some interesting facts about counties.



Settlements

There are three main kinds of settlement: villages, towns and cities. They are classified depending on how big or **small** the settlements are and the kinds of housing and facilities they have.

What is a village?



What is a town?



What is a city?



Compasses

A compass is a magnetic instrument used for finding directions. The four directions on a compass are called cardinal directions. They are north, east, south and west. The needle within the compass will always point towards the north.

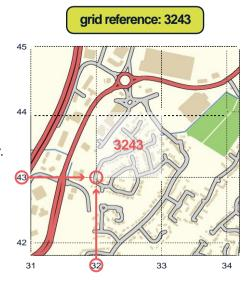


Four-figure grid references

Four-figure grid references are four numbers used to pinpoint a particular location on a map. Numbered lines called eastings and northings are used to pinpoint a square section on a map.

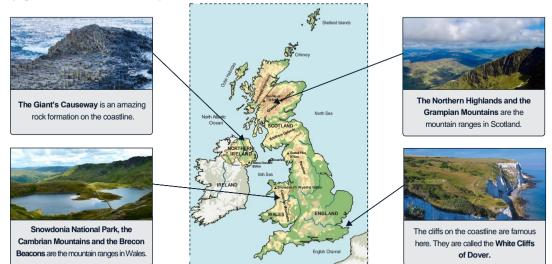
How to use them:

- 1. Look at the **eastings** and find the **1st number**.
- 2. Then look at the **northings** until you find the **2nd number**.
- 3. When you have found the **correct corner**, look at the square to the **top right of the corner**.



Physical features of the UK

The landscape of the UK is very varied. **Physical features** would be here even if there were no people around **(e.g. seas, mountains, rivers)**.



Human features of the UK

A human landmark is a **human-made feature** of a landscape or town that is recognisable from a distance.



www.grammarsaurus.