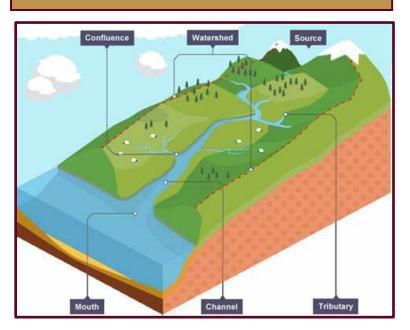
Y3 Geography – Rivers and The Water Cycle

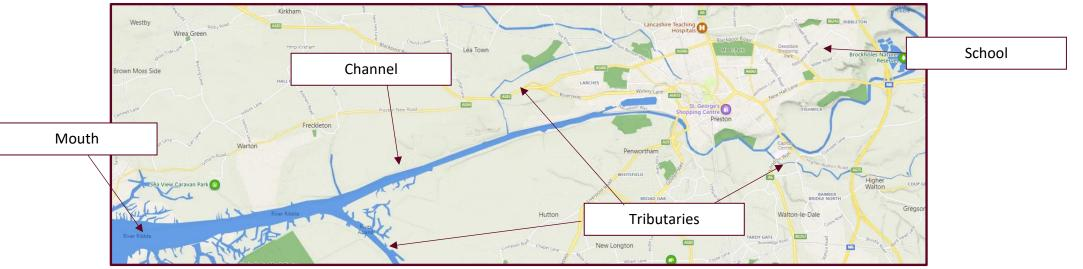
Parts of a River

EEDIA



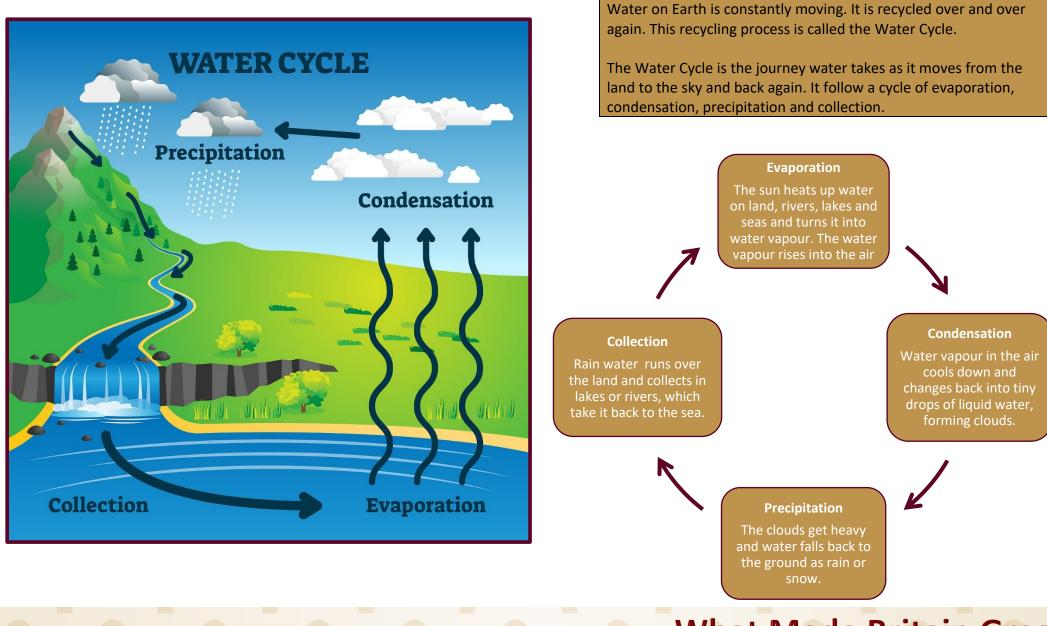
The River Ribble
*Our local river is the River
Ribble.
*It starts at Ribblehead (source)
*It's mouth is between
Southport and Lytham St. Annes
at the Irish Sea
*It is 121km long and flows
through North Yorkshire and
Lancashire
*The mouth of the river is about
10 miles wide.
*Both the Romans and The
Vikings used the River Ribble for
transporting things around the
country.

Vocabulary	
River	A flowing, moving stream of water
Lake	Large body of water that is surrounded by land and not part of an ocean
Sea	A large body of salt water
Source	Where a river begins
Channel	The path of a river
Tributary	A small river or stream that meets a large river
Mouth	Where a river enters the sea
Confluence	Where two rivers meet
Meander	A winding bend in a river
Estuary	The last section of a river before the sea
Watershed	Area of land where all of the water underneath it collects into the same river
Water Cycle	The journey of water on the Earth



What Made Britain Great

Y3 Geography – Rivers and The Water Cycle



What Made Britain Great

The Water Cycle