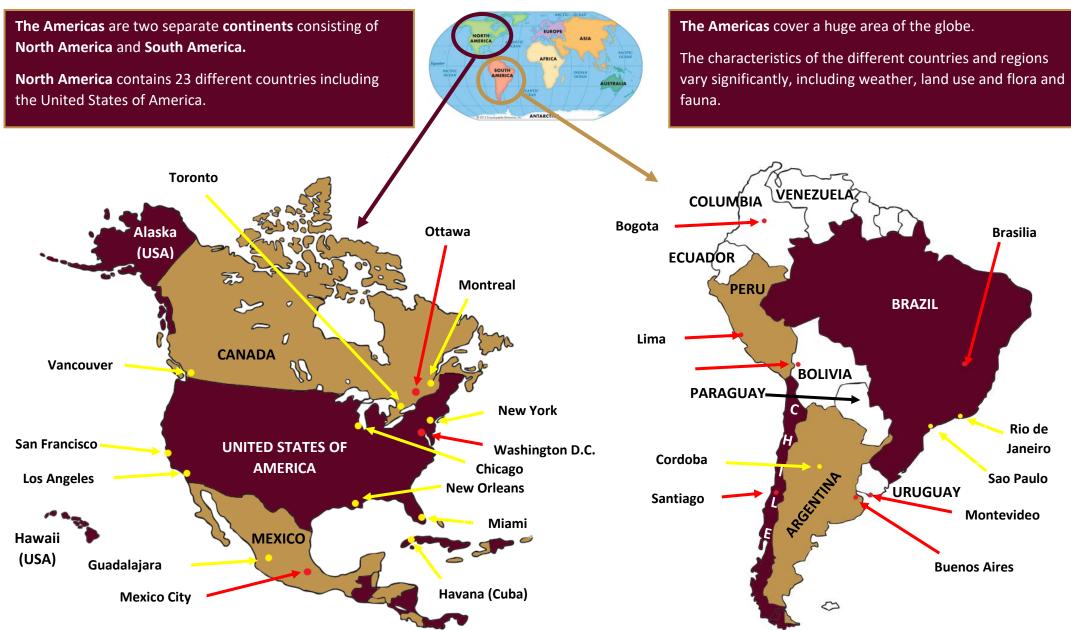


# Y5 Geography – The Americas



**American Roadtrip** 




# Y5 Geography – The Americas


# **10 Biggest Countries in North America**

- Canada
- United States of America
- Mexico
- Nicaragua
- Honduras
- Cuba
- Guatemala
- Costa Rica
- Domincan Republic

#### **North American Landmarks**











The physical geography is diverse. There are the Rocky Mountain. The Great Plains, deserts, large woodlands and forests and The Great Lakes.

North **America** 

North America is separated from South America by the human-made Panama Canal

The country of Greenland is the largest island on the planet. It is in North America but belongs to Denmark.









The Earth's fourth largest continent. It reachs from just north of the equator down to the Antarctic

The Amazon River runs through South America and is surrounded by the world's largest rainforest.

# South **America**

The continent has the world's driest desert (The Atacama) and the larrgest mountian range (The Andes).

Both tropical and glacial climates are present in South America and countries experience earth tremors and volcanic eruptions.


# **South American Countries**


- Argentina
- Bolivia
- Brazil
- •Chile
- Colombia
- Ecuador
- French Guiana
- Guyana
- Paraguay
- Peru
- Suriname
- Uruguay
- Venezuela


### **South American Landmarks**





















**American Roadtrip**