Westcliff Geography Knowledge Unit Progression



Disciplinary Knowledge

Locational Knowledge

Place Knowledge

Human and Physical Geography Geographical Skills and Fieldwork

Disciplinary Concepts

Place

Space

Scale

Interdependenc

Physical and Human Processes Environme ntal Impact Sustainab le Developm ent Cultural Awareness and Diversity

Curriculum Aims

- To develop contextual knowledge of the location of globally significant terrestrial and marine places, including their defining physical and human characteristics and how these provide a geographical context for understanding the actions of processes.
- To understand the processes that give rise to key physical and human geographical features of the world, how these are interdependent and how they bring about spatial variation and change over time.
- To be competent in the geographical skills needed to:
 - collect, analyse and communicate with a range of data gathered through experiences of fieldwork that deepen their understanding of geographical processes
 - interpret a range of sources of geographical information, including maps, diagrams, globes and aerial photographs
 - communicate geographical information in various ways, including through maps, numerical and quantitative skills and writing at length

Skills Progression

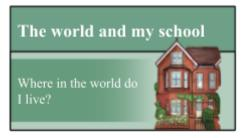
EYFS

Understanding the World: The Natural World

- Explore the natural world around them, making observations and drawing pictures of animals and plants.
- Know some similarities and differences between the natural world around them and contrasting environments, drawing on their experiences and what has been read in class.
- Understand some important processes and changes in the natural world around them, including the seasons and changing states of matter.







Place Knowledge	Loca Know	Physical and Hun Geography	
Place	Space	Scale	Physical and Human Processes
I can understand that places can have meaning to people.	I can understand that the world has seven continents. I can understand that the UK is split into countries and surrounding seas.	I can understand how my local area fits within the United Kingdom. I can understand how my classroom fits within the school. I can understand how my school fits on the street.	I can identify seasonal and daily weather patterns in the UK. I can identify how the weather varies around the world. I can identify human and physical features.





Place Knowledge	Locational	Knowledge	Physical and Human Geography	Geographical Skills and Fieldwork
Place	Space	Scale	Physical and Human Processes	I can use simple fieldwork and
I can understand that places can have meaning to people.	I can identify some key human and physical features of my local area.	I can understand how my local park fits within my local area.	I can understand human processes in my local area, including settlements and varied land use. I can identify human and physical geographical features in my local area.	observational skills to answer geographical questions. I can use directional language to describe a route. I can name and use cardinal directions. I can devise a simple, messy map. I can collect and record simple data.




				I can present simple data in a chart.
--	--	--	--	--





Place Knowledge	Locational Knowledge		Geography	and Fieldwork
Place	Space	Scale	Physical and Human Processes	I can use simple fieldwork and
I can understand that places can have meaning to people.	I can identify some key human and physical features of my local area.	I can understand how my local park fits within my local area.	I can understand human processes in my local area, including settlements and varied land use. I can identify human and physical geographical features in my local area.	observational skills to answer geographical questions. I can use directional language to describe a route. I can name and use cardinal directions. I can devise a simple, messy map. I can collect and record simple data. I can present simple data in a chart.

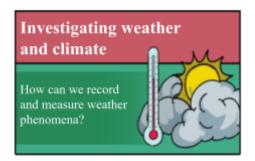




Place Knowledge	Locational Knowledge		Physical and H Physical and Human Processes	luman Geography Cultural Awareness and Diversity	Geographical Skills and Fieldwork
Place	Spac e	Scale			I can use atlases and globes to discover
I can understand that places can have meaning to people.	I can understand that the world has seven continents and five oceans. I can understand that the UK is split into countries and surrounding seas.	I understand that England, Scotland, Wales and Northern Ireland are countries within the UK, each with a capital city. I understand that Mexico/Norway is a North American/European country.	I can understand that the poles and equator impact the climate on Earth. I can identify and compare some key human and physical features of my local area to a contrasting locality using key vocabulary.	I can understand the similarities and differences between my country and other countries.	the continents and oceans of the world. I can use compass directions and locational and directional language to describe the location of features on a map. I can use aerial photographs and plan perspectives to recognise landmarks and devise simple maps.

			l can use a key.	
			I can use simple fieldwork and observational skills to study the school's geography.	





Physical and Human Geography	Geographical Skills and Fieldwork
Physical and Human Processes	I can carry out a geographical enquiry
I can understand the differences between weather and climate.	using simple fieldwork and observational skills.
I can understand that the poles and equator impact the climate on the Earth.	I can collect weather data using the
I can identify hot and cold areas of the world in relation to the poles and the equator.	equipment. I can record weather data.
	I can present my
	data. I can analyse
	data.
www.grammarsaurus.co.uk	



Geographical Skill





Place Knowledge	Locational Knowledge		Physical and H Physical and Human Processes	Cultural Awareness and Diversity	and Fieldwork
Place I can understand that places can have meaning to people. I can understand that people can choose to use land differently, and I can give some examples.	Spac e I can understand that the UK is split into countries and regions. I can understand that regions are split into counties. I understand that counties contain	Scale I understand that England, Scotland, Wales and Northern Ireland are countries in the UK. I can understand how my region is an area within England. I can differentiate	I can understand that land has height. I can identify mountains, hills and rivers on maps. I understand human processes in the UK,	I can understand that England is made up of different regions and counties. People living in these regions and counties may have different senses of identity based on where they live.	I can use compass points, four-figure grid references, symbols, and keys. I can devise a sketch map of my local area. I can identify physical features on a map. I can locate settlements on a
	settlements.	between settlements of various sizes, including cities, towns, villages, and hamlets.	including settlements and land use. I understand that land use patterns change over time. I can identify some key human and physical features of the UK and my region.		map. I can use maps and atlases to discover the United Kingdom.

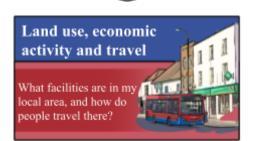


Place Knowledge		Physical and Human Geography		Geographical Skills and Fieldwork
Place	Physical and Human Processes	Environmental Impact	Sustainable Development	I can carry out a geographical enquiry using fieldwork and observational skills. I can record data. I can analyse data and evaluate fieldwork.



I can understand that people can choose to use land differently, and I can give some examples.	I can understand how bees are involved in physical processes.	I can understand how land use impacts the survival of bees. I can understand how personal choices on how to use land impact the environment.	I can suggest how to make the school locality more environmentally friendly.	I can devise a simple map using information learnt from a geographical enquiry.
--	---	--	--	---






Place Knowledge	Locationa	l Knowledge	Physical and He Physical and Human Processes	uman Geography	Geographical State
Place	Spac e	Scale		Interdependence	I can plan a geographical enquiry using fieldwork and observational skills. I can use digital mapping to collect data. I can record data using tables and questionnaires. I can present collected data using bars and charts. I can analyse data and explain what I have learnt.

Place Knowledge	Locational Knowledge		Physical and H Physical and Human Processes	uman Geography Cultural Awareness and Diversity	Geographical State and Fieldway
Place	Spac e	Scale			I can use atlases, maps and globes to locate places and describe features studied.






meaning to people and make some suggestions or examples. I understand that people can choose to use land in different ways, depending on the land's physical geography. I can understand the similarities and differences between my region and Campania/South Aegean and give some examples.	I can identify the continents of the world. I can use maps to identify some of the countries of Europe and their capital cities. I can identify some key physical features and settlements in Campania/South Aegean. I can identify the location of my region in England and the key human and physical features. I can identify the position and significance of latitude, longitude, the northern and southern hemispheres, the tropics of Cancer and Capricorn, the Arctic and Antarctic circles and the Prime/Greenwich Meridian.	I can understand how my region is an area within England with different-sized settlements. I can understand that Campania/South Aegean is a region within Italy/Greece, with settlements of different sizes. I can understand that England and Italy/Greece are countries within the continent of Europe.	I can understand that physical processes are the natural forces that change Earth's physical features. I understand how tectonic movement has shaped the Earth's surface. I understand how earthquakes and volcanoes happen and can identify some key events in Campania, Italy/South Aegean, Greece. I understand human processes in my region and Campania/South Aegean, including settlements and economic activity.	I can understand the diversity of human heritage by identifying and locating cultural features such as landmarks, historical sites and cultural centres.	
---	---	---	--	--	--










Place Knowledge	Locational Knowledge		Physical and Human Geography	Geographical Skills and Fieldwork
Place	Spac e	Scale	Physical and Human Processes	I can use atlases, maps and globes to locate places and
I understand that places can have meaning to people and make some suggestions or examples. I understand that people can choose to use land in different ways, depending on the land's physical geography.	I can identify the location of my settlement and region in England and the key human and physical features. I can understand and describe human geography, including types of settlement and land use.	I can understand how my region is an area within England with different-sized settlements. I can understand that my local settlement is within a region of England, which is a country within the continent of Europe.	I can understand and describe human geography. I understand human processes in my local settlement, including land use, types of settlements and economic activity.	describe geographical features studied. I can use digital maps (Digimap for Schools) to observe, record and present the human and physical features in my local settlement using a sketch map. I can use the eight points of a compass, four-figure grid references, symbols and key, to build my knowledge of my local settlement.






Locational Knowledge	Physical and Human Geography	Geographical Skills and Fieldwork
Space	Physical and Human Processes	I can plan a geographical enquiry using fieldwork and observational skills.
I can identify climate zones worldwide and their relation to the equator and poles.	I can understand the differences between weather and climate and give examples. I can explain how the equator, poles, circles and tropics affect climate. I can give reasons for the climate and weather in the United Kingdom. I can identify climate zones worldwide and their relation to the equator and poles.	I can collect weather data using a range of equipment. I can record weather data in a variety of ways. I can present my data using charts and graphs. I can analyse data and explain what I have learnt.







Place Knowledge			Physical and H Physical and Human Processes	uman Geography Cultural Awareness and Diversity	Geographical Skills and Fieldwork
Place	Spac e	Scale			I can use atlases, maps and globes to
I understand that people can choose to use land in different ways and that this can depend on the land's physical geography and climate, and I can give some examples.	I can identify the location of my region in England and the key human and physical features. I can identify some of the countries of North/South America and their capital cities. I can identify some key settlements in the Western USA/Northern Brazil.	I can understand how my region is an area within England, and there are counties, towns and cities within my region. I can understand that England is a country within the continent of Europe. I can understand that the USA/Brazil is a country within the North American/South American continent. I can understand that Western USA and Northern Brazil are regions within the USA and Brazil. I understand that there are states, cities, and towns within the West Region of the USA and the North Region of Brazil. I can make comparisons between my country and the USA/ Brazil in terms of the size of the land and the	I can understand that physical processes are the natural forces that change Earth's physical features, e.g. the water cycle. I can understand and explain rivers and mountains and how they are formed and identify some key examples in the Western USA/Northern Brazil.	I can understand the diversity of human heritage by identifying and locating cultural features such as landmarks, historical sites and cultural centres.	locate places and describe features studied.

I can give examples of how the landscape in the Western USA/Northern Brazil varies massively, e.g. climate zones, vegetation belts and biomes. I can identify how physical geography and climate can affect the type and location of settlements in my region and the Western USA/Northern Brazil. I can identify the Prime/Greenwich Meridian and time zones, including day and night.	I can understand how tectonic movement has shaped the Earth's surface. I understand human processes in my region and Western USA/Northern Brazil, including settlements and economic activity.		
---	---	--	--








Place Knowledge	Locational Knowledge	Physical and Human Geography	Geographical Skills and Fieldwork
Place	Space	Physical and Human Processes	I can plan a geographical
I can understand that physical features are significant within the local area in which they are located.	I can identify the names and locations of the five longest rivers in England. I can identify the location of a river in my region. I can identify the location of the River Trent.	I can identify key features of the River Trent basin, including the source and the mouth. I can understand what rivers are and how they are formed. I can name and explain the different features of rivers.	enquiry using fieldwork and observational skills. I can record data in a variety of ways. I can present my data using charts and graphs. I can analyse data and explain what I have learnt.





Place Knowledge	Locational Knowledge		Physical and Human Geography	Geographical Skills and Fieldwork
Place	Space	Scale	Physical and Human Processes	I can plan a geographical enquiry using fieldwork
I can understand that physical features are significant within the local area in which they are located.	I can name biomes and vegetation belts that are found across the world. I can name the biomes and ecosystems found in the UK. I can identify the location of the New Forest.	I can understand that you can find different ecosystems, vegetation belts and biomes within countries.	I can understand how the climate impacts the landscape through biomes and vegetation belts. I can understand what animals, plants and habitats can be found in a woodland ecosystem in the UK.	and observational skills. I can collect data using a range of equipment. I can record data in a variety of ways. I can present my data using charts and graphs.

			I can analyse data and explain what I have learnt.
			I can use compass points and six-figures and references to build my knowledge of the world.
	₩ww.gram	nmarsaurus.co.uk	





Place Knowledge	Locational Knowledge		Physical and Human Physical and Human Processes			Sustainable Development
Place	Spac e	Scale		Interdependence	Environmental Impact	
I understand that people in a particular region can have a strong identity linked to the landscape and heritage of their region.	I can identify the location of my region within England. I can use clues to identify my region's key human and physical geographical features and landmarks.	I can understand how my region is an area within England, and there are counties, towns and cities within my region. I can understand how England is one country within the continent of Europe and the links it has with other countries in Europe.	I can understand human processes in the United Kingdom, including agriculture, waste management, automation, energy generation, water use and the global market. I can explain how economic activity in the United Kingdom has changed over time.	I can understand how the United Kingdom and other countries depend on each other via the trade of resources and products. I can understand that events in other places can impact the UK.	I can outline the environmental impact caused by different economic activities in the UK.	I can use facts and evidence to judge the sustainability of economic activity in the UK.





Place	Physical and Human	Physical and Human		Sustainable	Geographical Skills
Knowledge	Processes	Geography		Development	and Fieldwork
Place		Interdependence	Environmental Impact		I can plan a geographical enquiry using fieldwork and observational skills. I can collect data using a range of equipment. I can record data in a variety of ways. I can present my

I can understand that the impact on the environment in an area has an impact on the people who live there and their feelings about their local area.	I can understand that human actions can disrupt the natural physical processes on Earth.	I can understand that what happens in the United Kingdom can impact other places. I can understand that events in other places can impact the UK. I can understand that the actions of individuals can have a large-scale impact.	I can explain the impact that plastic waste has on the environment.	I can make suggestions on how the school can reduce the impact it is having on the environment.	data using charts and graphs. I can analyse data and explain what I have learnt.
--	--	---	---	---	--

