## Year 5 and 6: Stratford Knowledge Mat

# Subject Specific Vocabulary Dozen

Enquiry	Is a question that you set out to prove or disprove.		
Tourism	Places people travel to		
	frequently because of the		
	attractions.		
Topography	Is the study of the land		
	54.1455.		
Amenities	A desirable or useful feature		
	or facility of a building or		
	place		
Rural/urban	Countryside/town		
Agriculture	Farming which centres		
	around growing crops		
Economy	Bringing in wealth and		
-	spending		
Grid references	The numbered squares on a		
Grid references	map used to locate a place.		
Digital map	A map that uses technology		
2.8.caap	such as a satnav.		
Ordnance Survey	Detailed maps of Great		
•	Britain where each square		
maps	represents 1km squared (1km²).		
Scale	Map scale refers to the		
330.0	relationship (or ratio)		
	between distance on a map		
	and the corresponding		
	distance on the ground. For		
	example, on a 1:100000 scale		
	map, 1cm on the map equals		
CIC1	1km on the ground		
GIS system	is a computer system for capturing, storing, checking,		
	and displaying data related		
	to positions on Earth's		
	surface.		

### Key questions

Where is Stratford-upon Avon?

How has the settlement of Stratford- upon Avon changed over time?

What are the physical and human geography features of the town?

What can we learn about Stratford from maps, photographs and field work?

How do we use our information about Stratford -upon Avon to develop a line of enquiry to investigate?

How do we collect information for our enquiry?

How do we present our findings?

What does this tell us about Stratford- upon Avon?

What was Stratford like when

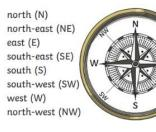
Shakespeare lived there?

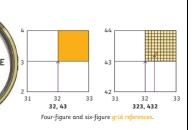







#### Eight Compass Points





### **Exciting Books**







# Sticky Knowledge about the topic Stratford

- Stratford upon Avon is a town situated in South Warwickshire.
- It is sited on the River Avon and became a town in 1196.
- Located close to the Cotswolds, Stratford was a major centre for the processing, marketing and distribution of sheep products, which offered a wealth of new business opportunities to the locals.
- It is famous because Shakespeare lived there in the Tudor times
- The Tudors is a period of history that started in 1485 and lasted until the death of Elizabeth I in 1603.
- The theatre, known as RSC, was built in 1879
- Stratford is a popular place for tourists to visit. It is estimated that half the people who visit Stratford are tourists
- Tourism provides jobs and brings money into the local economy
- We can give directions using eight points of the compass and use six-figure grid references to locate places on a map